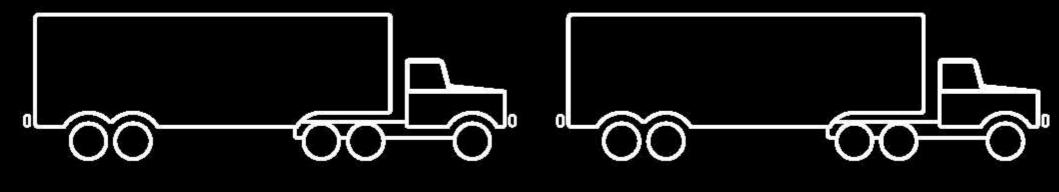
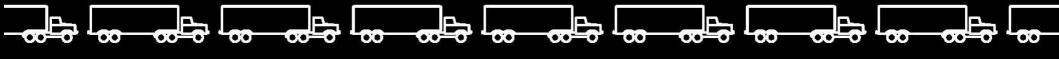
LONGSPAN LIVE LOAD STUDY

Dana.Feng@la.gov

TRUCK PLATOONS & EV LOADS

Andrew.DeVault@dot.state.fl.us





TRUCK PLATOON/CONVOY

PROS

- Reduce fuel costs, ~10%
- Reduce labor costs
- Improve reaction time

CONS

- Traffic interaction: enter, exit, and passing
- Fractious state-to-state regulations
- Unquantified impacts, like overloading

PLATOONING (CONVOY)

PLATOON FOLLOWING DISTANCE?



100'+



50'



10'

"The two trucks traveled at a separation distance of approximately 65 feet,..."

https://www.ccjdigital.com/peloton-holds-1000-mile-platooning-demo-in-florida/

"...45 to 50 feet at 55 mph..."

http://www.ttnews.com/articles/fhwa-demonstrates-3-truck-platoon-virginia

"It is unlawful for the driver of any motor truck.....follow within 300 feet of another motor truck,"

2018 FL SB 1104 https://www.flsenate.gov/Session/Bill/2018/01104/?Tab=BillText

FOLLOWING DISTANCE?

LEGAL LIMITS, SINGLE TRUCK

VS

LEGAL LIMITS, PLATOON TRUCKS

PLATOON LOADING?

DO PLATOONS REALLY OVERLOAD BRIDGES?



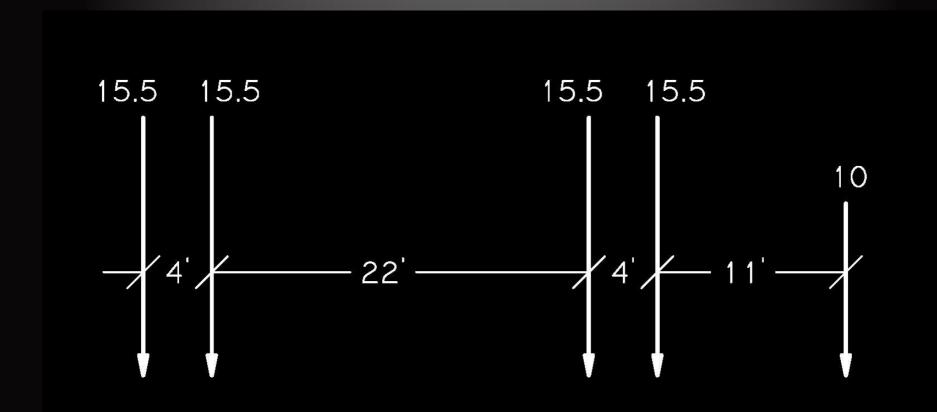




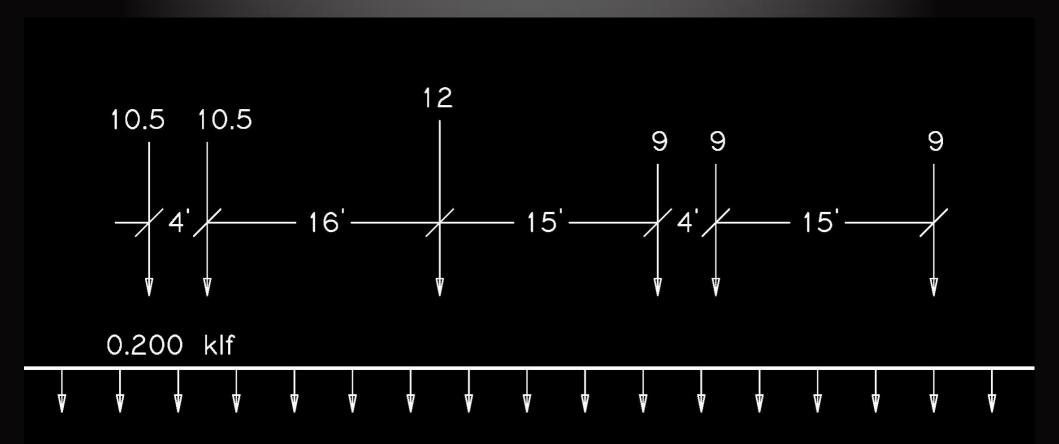
* LOAD RESTRICTED. * SPEED LIMIT 15 KM PER HOUR. * DO NOT APPLY BRAKES OVER THE BRIDGE. ONLY ONE LOADED/EMPTY TRUCK AT ATIME. * PEDESTRIANS AND OTHER PRIVATE VEHICLES ARE PROHIBITED TO USE THIS BRIDGE. * FOLLOW THE INSTRUCTIONS OF SECURIFY PERSONNEL ON DUTY.



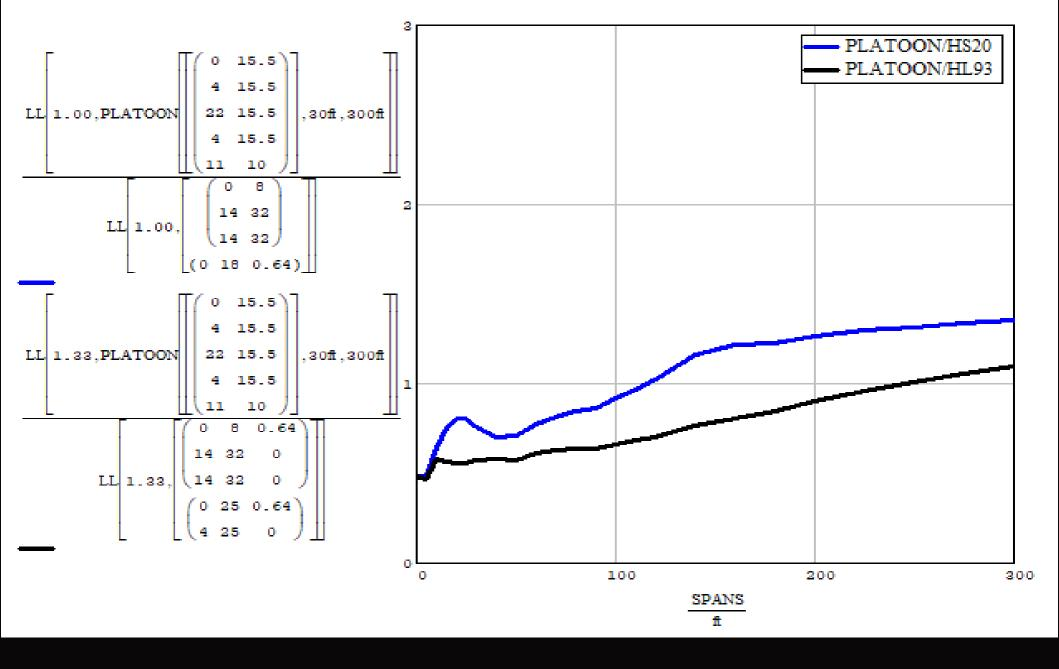
DOES LEGAL LOADING DESCRIBE PLATOONS?



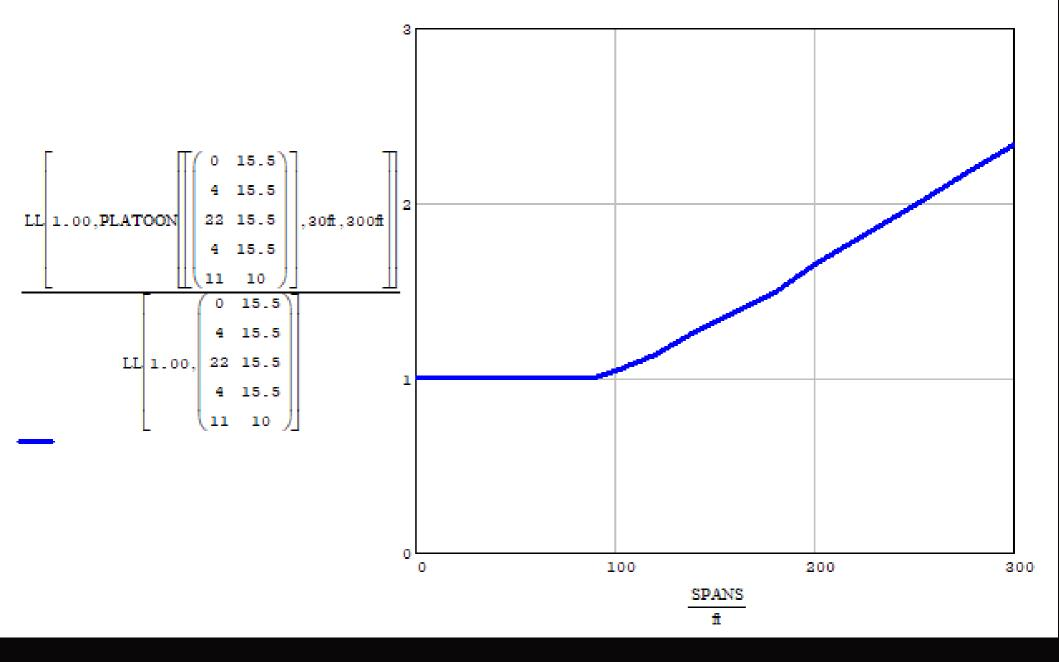
MBE 3S2



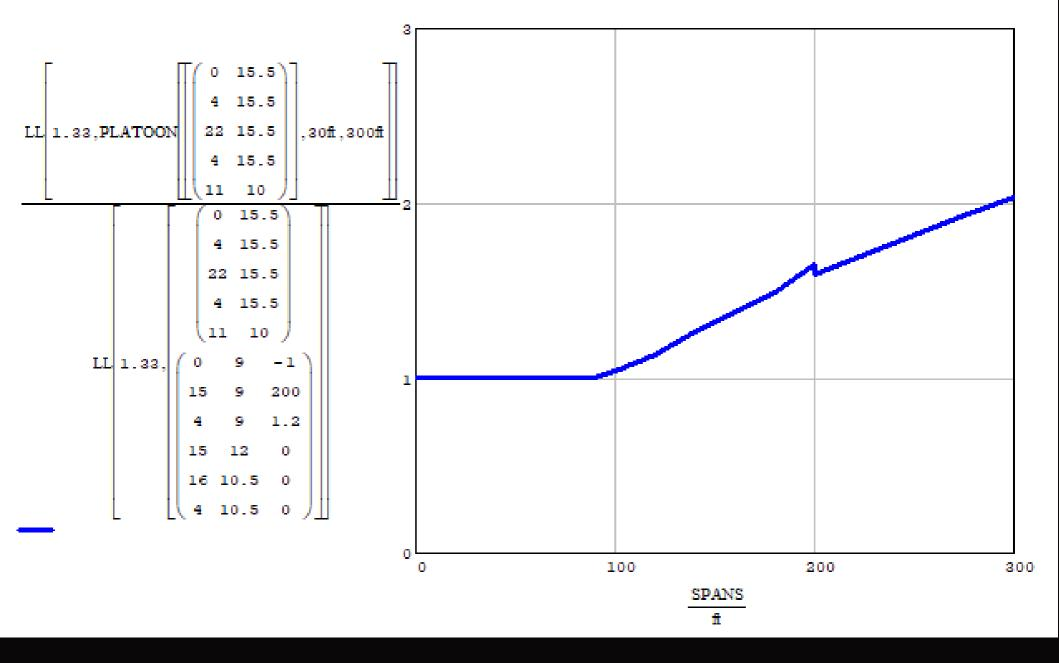
LRFR MBE LANE LOAD SPAN > 200'



(PLATOON 3S2)/(DESIGN)



(PLATOON 3S2)/(SINGLE 3S2)



(PLATOON 3S2)/(3S2 or LANE)

TRUCK PLATOONS

Kevin Dopart of USDOT Vehicle Safety & Automation. Expert. https://www.its.dot.gov/press/2014/kevin_dopart.htm, kevin.dopart@dot.gov

Steve Boyd of Peloton. Lobbyist.

https://lobbying.wi.gov/Mobile/PrincipalInformation/2017REG/Information/7748

Truck Platooning, Past, Present, and Future. Rolf Lockwood. 04-08-2016. https://www.truckinginfo.com/156677/truck-platooning-past-present-and-future

Review of Aerodynamic Drag Reduction Devices for Heavy Trucks and Buses. Jeff Patten Et Al. National Research Council Canada, Centre for Surface Transportation Technology Project 54-A3578. 05-11-2012. http://www.tc.gc.ca/en/programs-policies/programs/documents/AERODYNAMICS_REPORT-MAY_2012.pdf

EMERGENCY VEHICLES

A House Transportation and Infrastructure Committee Hearing discussed EVs during the markup for H.R. 3736 on 10-22-2015. Subsequently H.R. 22 passed EV legislation. https://youtu.be/99KuKrsrTMA 3:36:30-3:42:00

Dumb Laws: Fire Truck Weight Limits. Editorial, Illinois Truck Enforcement Association. 09-03-2016. http://illinoistruckcops.org/?p=7517

PLATOONING REFERENCES

EV CLASSIFICATION AND POSTING

FULL COMMITTEE A RKUP

livestream

October 22, 2015 @ 10:00am

transport musegov

EV

TRANSPORTATION COMMITTEE 10-22-2015 3:36:30 TO 3:42:00

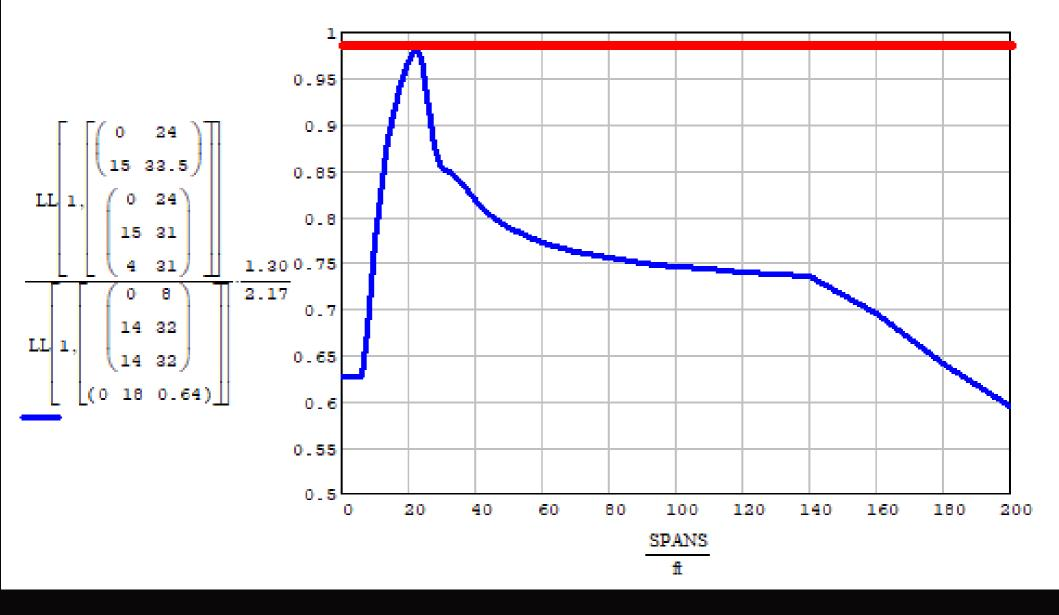
DO FIRE TRUCKS REALLY OVERLOAD BRIDGES?



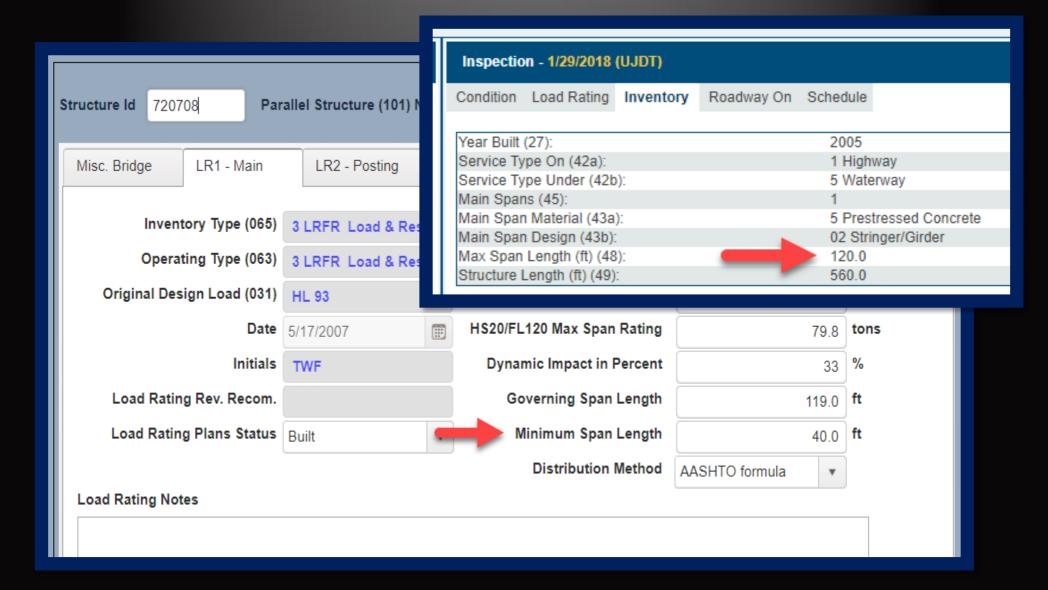




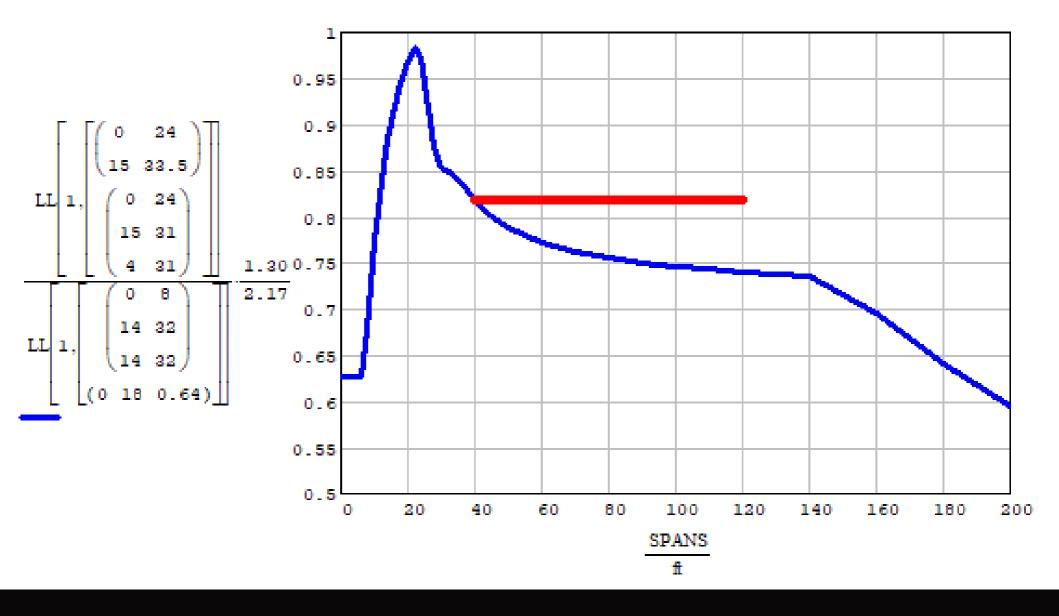
EV CLASSIFICATION



HS20 INVENTORY RATING FACTOR NEEDED FOR EV



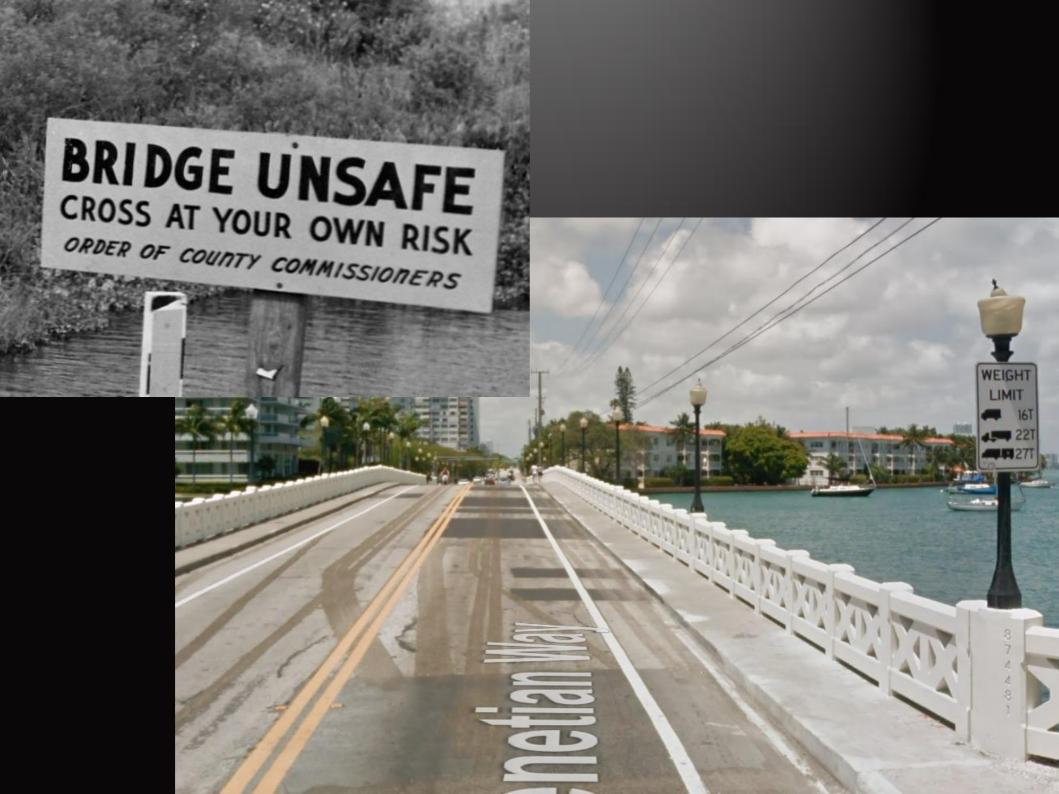
MININMUM & MAXIMUM SPAN LENGTH



HS20 INVENTORY RATING FACTOR NEEDED FOR EV

POSTING SIGNS VS RESTRICTION MAPS






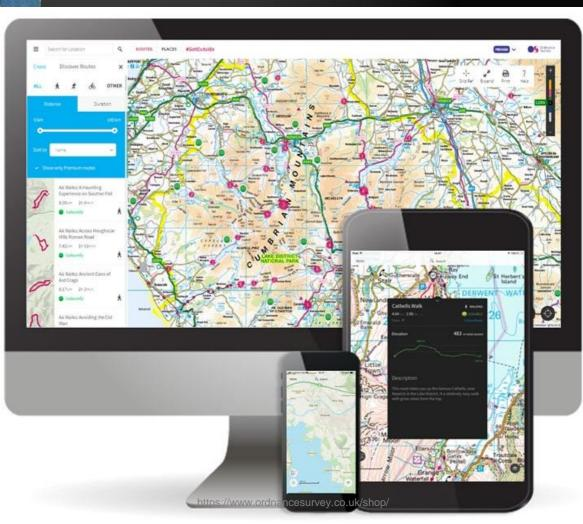


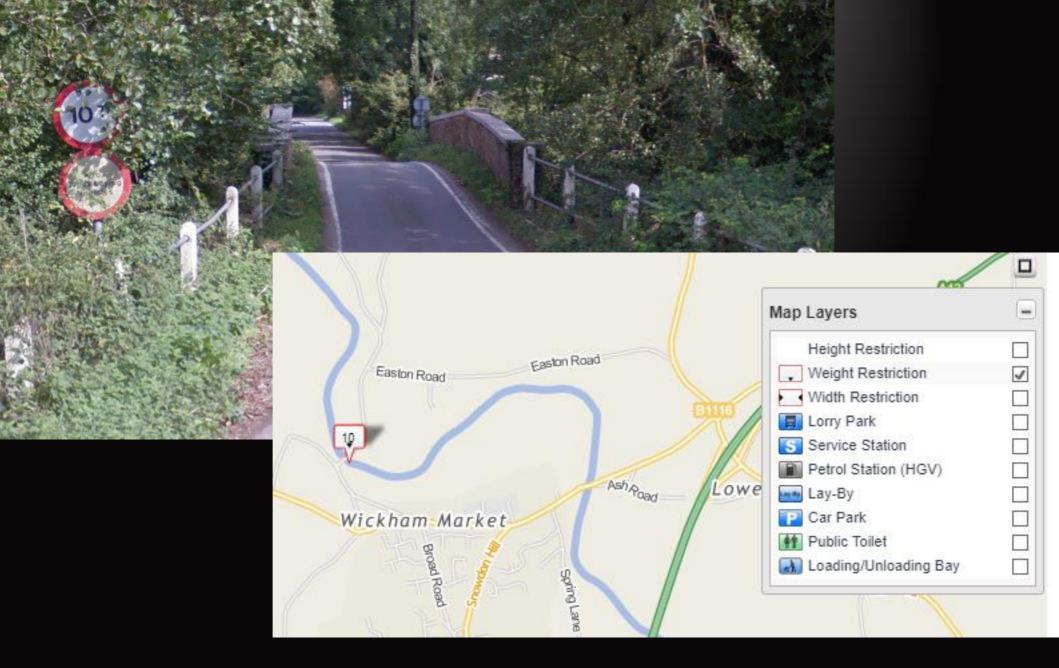




https://buy.garmin.com/en-US/US/p/162982

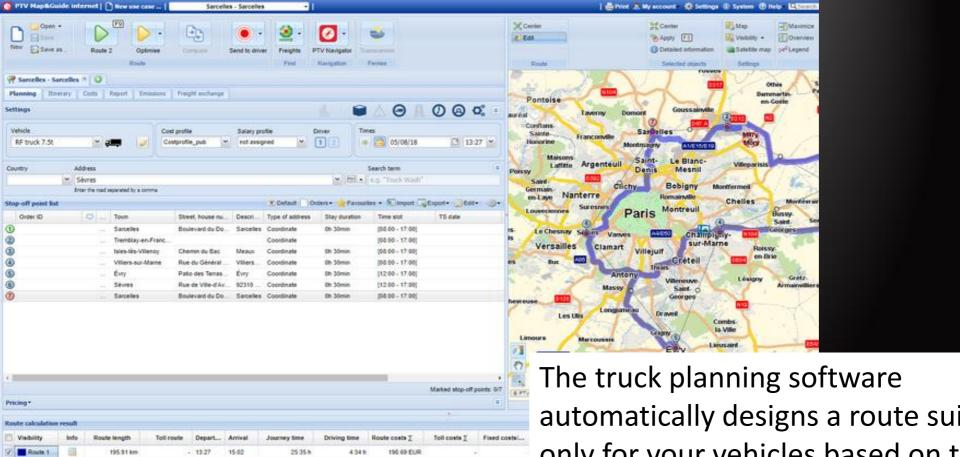






POSTING MAPS

http://www.freightjourneyplanner.co.uk/



automatically designs a route suitable only for your vehicles based on their attributes and excludes road sections unsuitable for trucks and HGVs such as roads with height and weight restrictions.

POSTING MAPS

https://www.ptvgroup.com/



Simply enter the height, width, length, weight and axle load for your vehicle and avoid roads not suitable for your truck/cargo.

POSTING MAPS

http://www.sygic.com

END

QUESTIONS FOR RADBUG

Has any state posted an EV restriction sign on the Interstate?

Should EVs be required to use and abide truck-specific electronic routing maps, when they:

- (1) are known by vehicular registration
- (2) need advance warning for travel
- (3) carry GPS routing devices anyways

Given the number of special new vehicles (EVs, platoons, wreckers), and the maturity of GPS routing and tracking devices, should US bridge operations post special bridge weight restrictions with a national map?